



Presentation of some socioeconomic information on the MAPs in the Adriatic

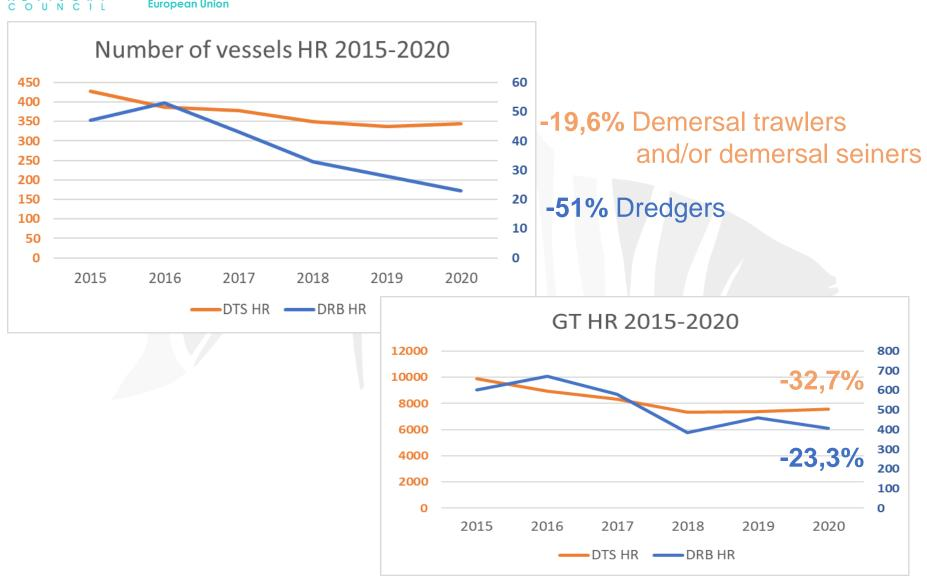
Demersal fleet







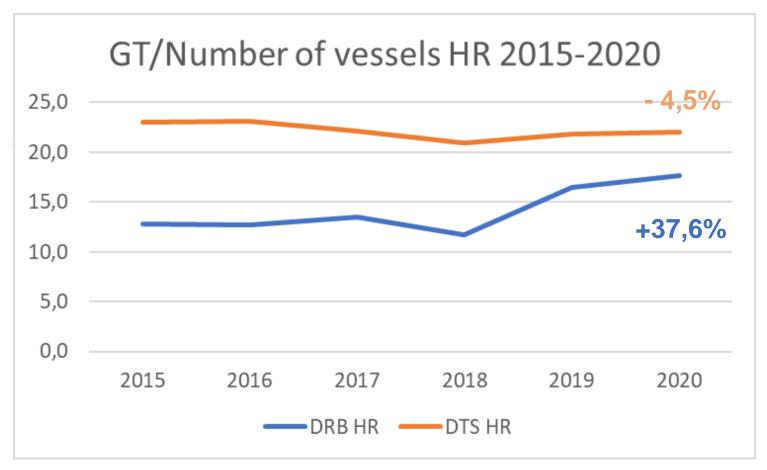
Croatian side – Number of vessels and GT







Croatian side – Number of vessels and GT



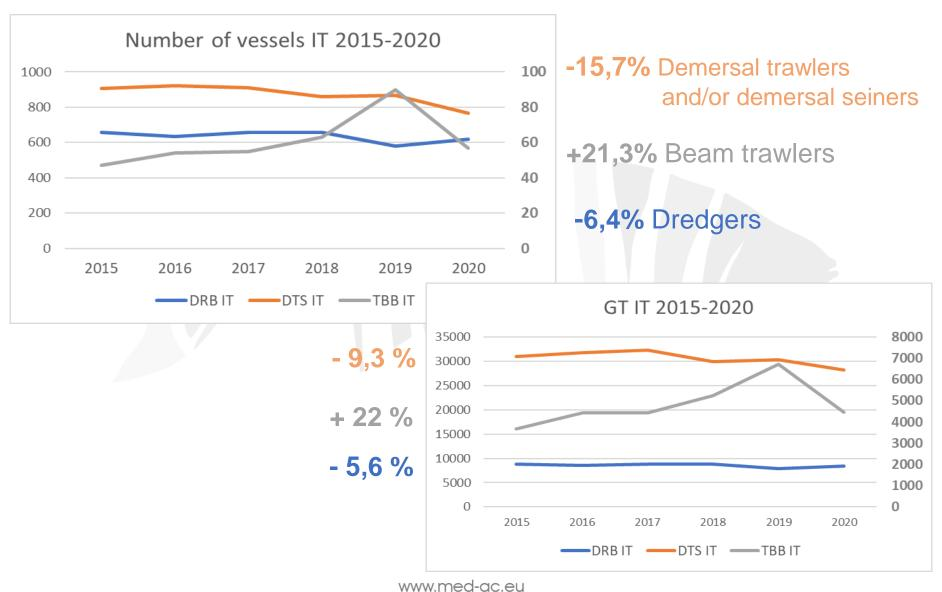
Demersal trawlers and/or demersal seiners

Dredgers





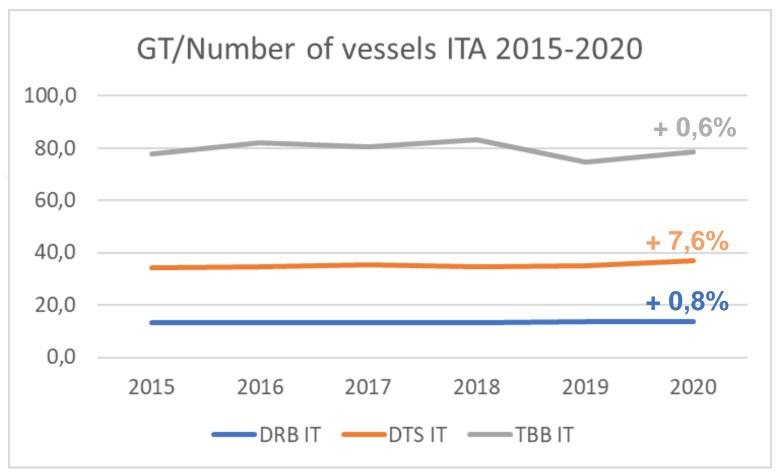
Italian side – Number of vessels and GT







Italian side – Number of vessels and GT



Demersal trawlers and/or demersal seiners

Dredgers

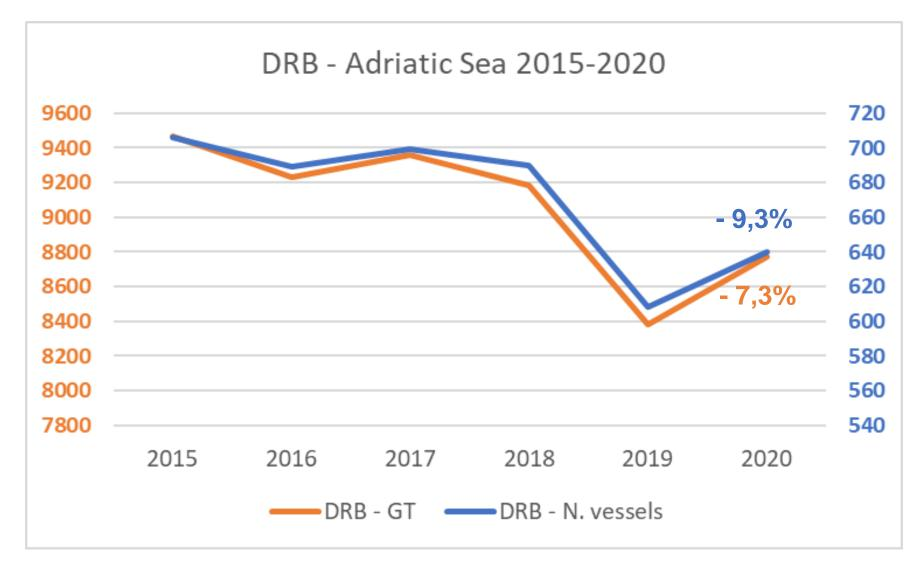
Beam trawlers

www.med-ac.eu





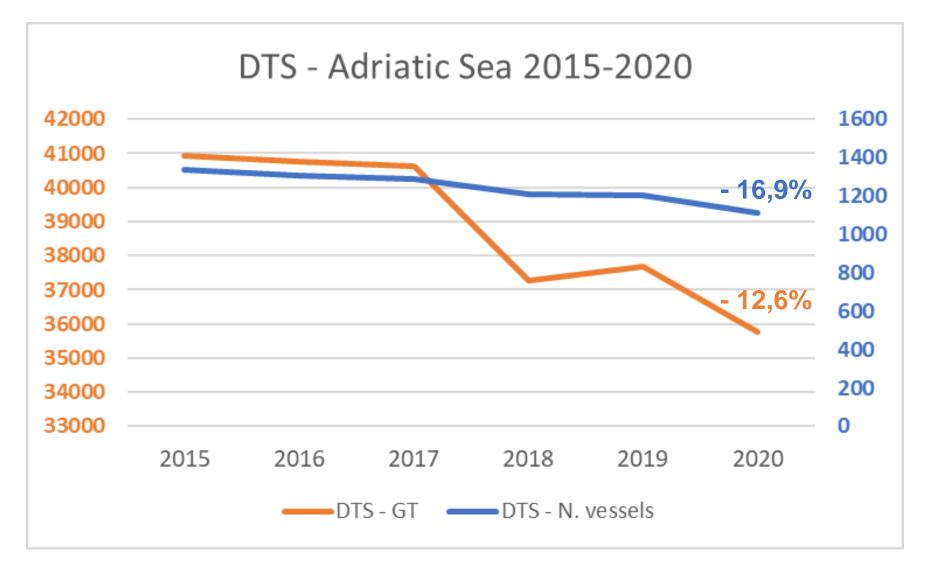
Adriatic Sea – Dredges trend





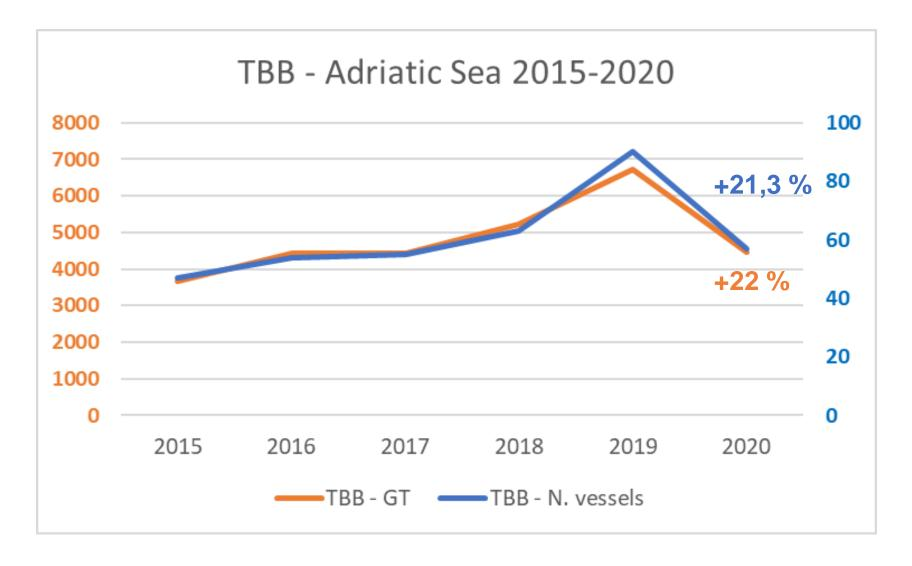


Adriatic Sea – Demersal trawlers and/or demersal seiners













INFO segreteria@med-ac.eu

Data source

- Report REPUBLIC OF CROATIA Ministry of Agriculture Directorate of Fisheries Annual report on balance between fishing capacity and fishing opportunities for 2020
- Nisea, 2022. Rapporto sull'andamento economico della flotta italiana per regione.

